

## CITY OF MADISON CITY ENGINEERING DIVISION DEPARTMENT OF PUBLIC WORKS PLAN OF PROPOSED IMPROVEMENT WEXFORD POND DREDGING

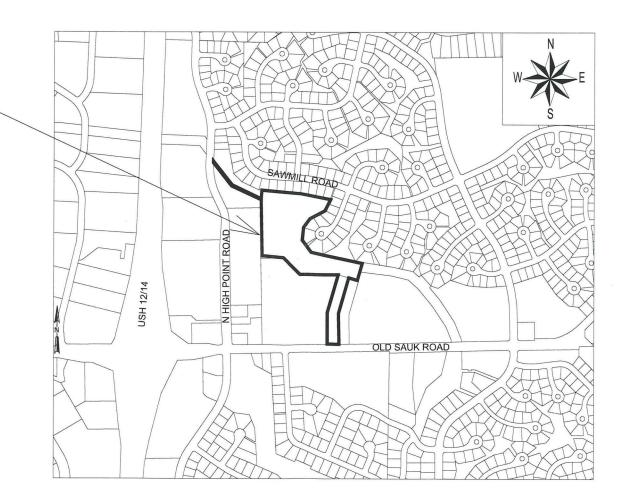
## INDEX OF SHEETS


SHEET NO. 1	TITLE SHEET
SHEET NO. 2	GENERAL NOTES AND LEGEND
SHEET NO. 3-4	CONSTRUCTION DETAILS
SHEET NO. 5	EXISTING CONDITIONS
SHEET NO. 6-8	EROSION CONTROL AND GRADING PLAN
SHEET NO. 9	OUTFALL PIPE PROFILES
SHEET NO. 10-12	RESTORATION PLAN
SHEET NO. 13	CONSTRUCTION ACCESS PLAN
SHEET NO. 14-15	VEGETATED ACCESS PLAN AND PROFILE
SHEET NO. 16-17	POND CROSS SECTIONS
SHEET NO. 18-21	VEGETATED ACCESS CROSS SECTIONS

PROJECT

**LOCATION** 

CITY PROJECT NO. 12750 CONTRACT NO. 8876





Revision #1 Revised 10/24/23 - Updated Sheet 13 Revision #2 Revised 12/21/23 - Updated Sheet 3

## <u>LEGEND</u>

EXISTING

EXISTING RIGHT OF WAY
EXISTING PROPERTY LINE
EXISTING GAS LINE
EXISTING SANITARY SEWER
EXISTING WATER MAIN
EXISTING STORM SEWER
EXISTING TELEPHONE LINE
EXISTING UNDERGROUND ELECTRIC LINE
EXISTING OVERHEAD ELECTRIC LINE
EXISTING FIBER OPTIC LINE
EXISTING FENCE
CONTROL POINT
EXISTING BENCHMARK
SOIL BORING
EXISTING DECIDUOUS/CONIFEROUS TREE
EXISTING TREE STUMP
EXISTING MANHOLE
EXISTING INLET
EXISTING CATCH BASIN
EXISTING POWER POLE
EXISTING LIGHT POLE
EXISTING GAS VALVE
EXISTING SIGN
EXISTING WATER VALVE
EXISTING WATER MANHOLE
EXISTING FIRE HYDRANT
WETLAND DELINEATION
WETLAND BUFFER
APRON END WALL
IRON PIPE

OH	
) — FO —	
- x x	
Δ	
+	
∲ © <sup>xx</sup>	
€}/₩	
Д	
$\bigcirc$	
77772	
•	
-×-	
$\otimes  \mathrm{GV}$	
$\otimes$ WV	
WM	
Y	
///////////////////////////////////////	
١̈́Ь	
P	

P

PROPERTY LINE TREE LINE

		###	###	###	###	ΒY		2
PRC	POSED	##	###	###	###	DATE	e: NONE	
G G	PROPOSED GAS LINE						Scale:	
SAN SAN	PROPOSED SANITARY SEWER						AM	
w	PROPOSED WATER MAIN					z	3 11:09	
wvv	PROPOSED WATER MAIN W/ CASING	#	#	#	###	REVISION	6/2/2023 11:09	
ST ST	PROPOSED STORM SEWER					Ľ.	Date:	
TTTT	PROPOSED TELEPHONE LINE						: TAW	
ееее	PROPOSED UNDERGROUND ELECTRIC LINE	L				×	Designed By:	750
F0 F0	PROPOSED FIBER OPTIC LINE	##	##	##	###	MARK	Desiç	12750
x x x x	PROPOSED FENCE		0		7	•	ų	2
_00000	PROPOSED SILT FENCE	1 1	1275(		OF MADISON	$\overline{\mathbf{S}}$	8876	$\tilde{\mathbf{n}}$
	PROPOSED SHEET PILING		2			Ś		
X	PROPOSED INLET PROTECTION				A N			
C	PROPOSED END CAP				Ľ	-		
⊗w∨	PROPOSED WATER VALVE							
Y	PROPOSED FIRE HYDRANT						Q	2
S	PROPOSED SANITARY SEWER MANHOLE				C	)	F	-
57	PROPOSED STORM SEWER MANHOLE						CONTRACT NO	
	PROPOSED INLET						NT	
	FUTURE PROJECT BY OTHERS						C	5
	MAJOR CONTOUR							
	MINOR CONTOUR							
	CULVERT						אן פתפחל לאת	a regella and

Notes a a

S:\MAD\1000--1099\1020\126\Drawings\CAD\Civil 3d\Sh

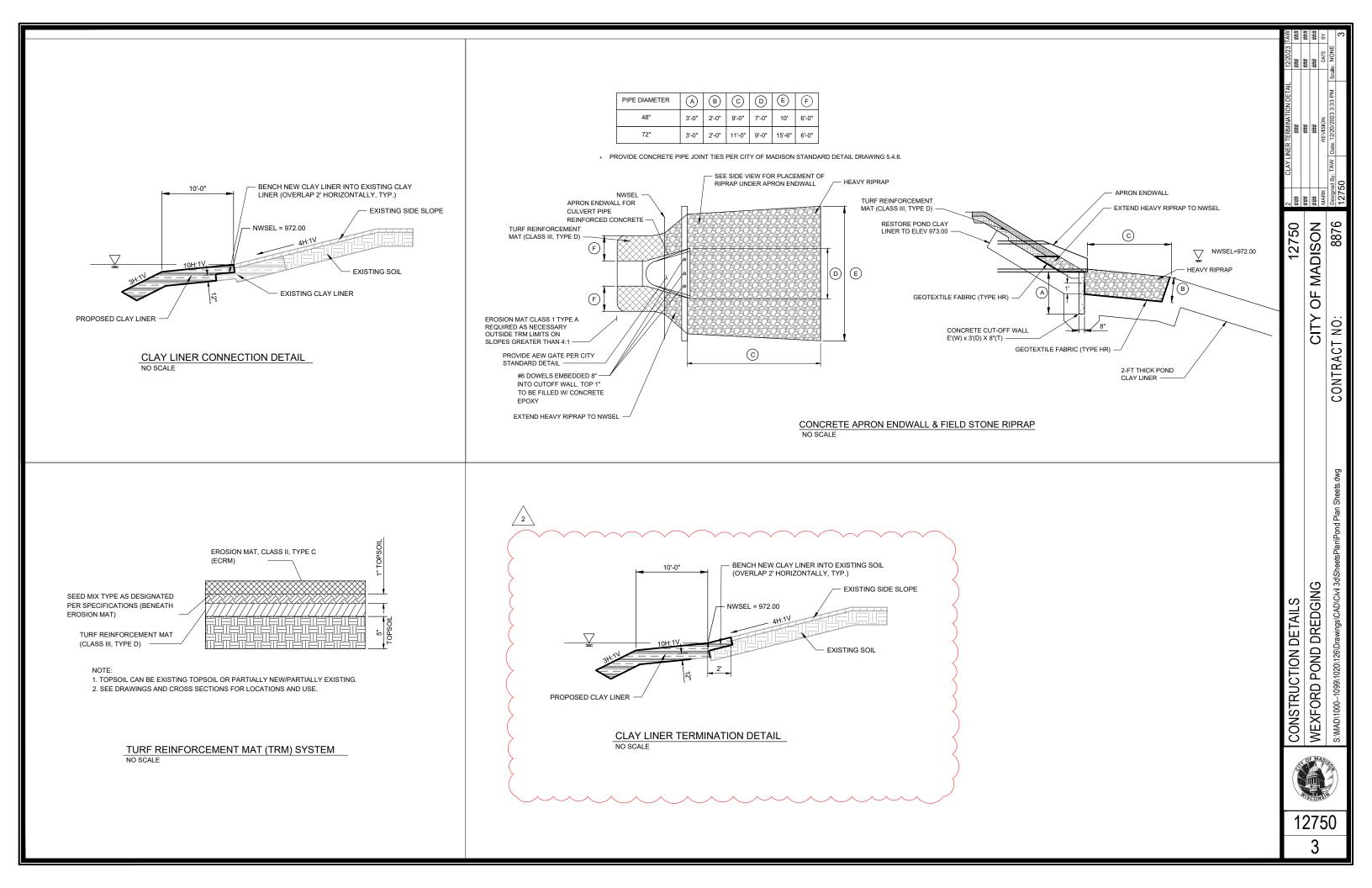
GENERAL NOTES & LEGEND WEXFORD POND DREDGING

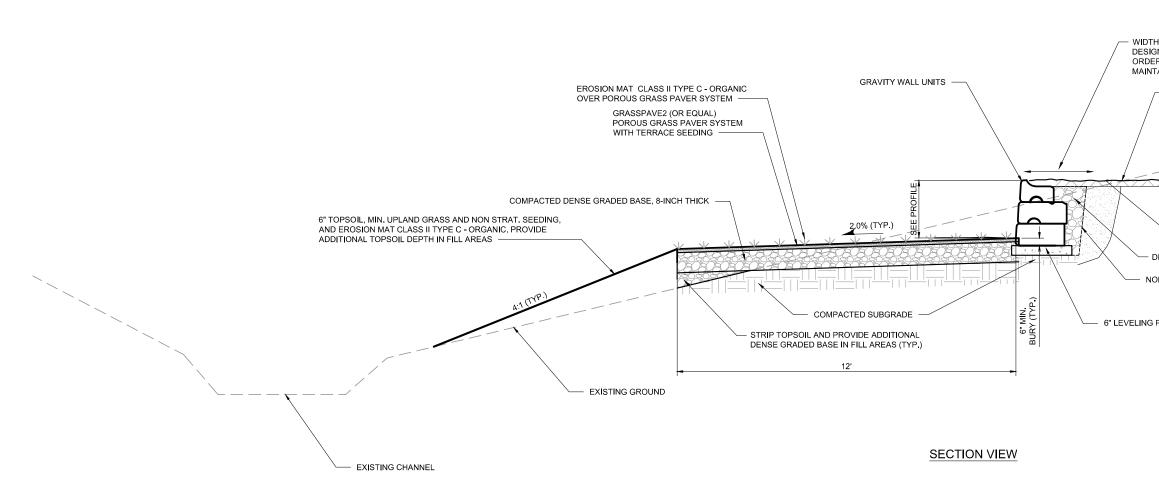
OF MAL

A CONSIL

12750

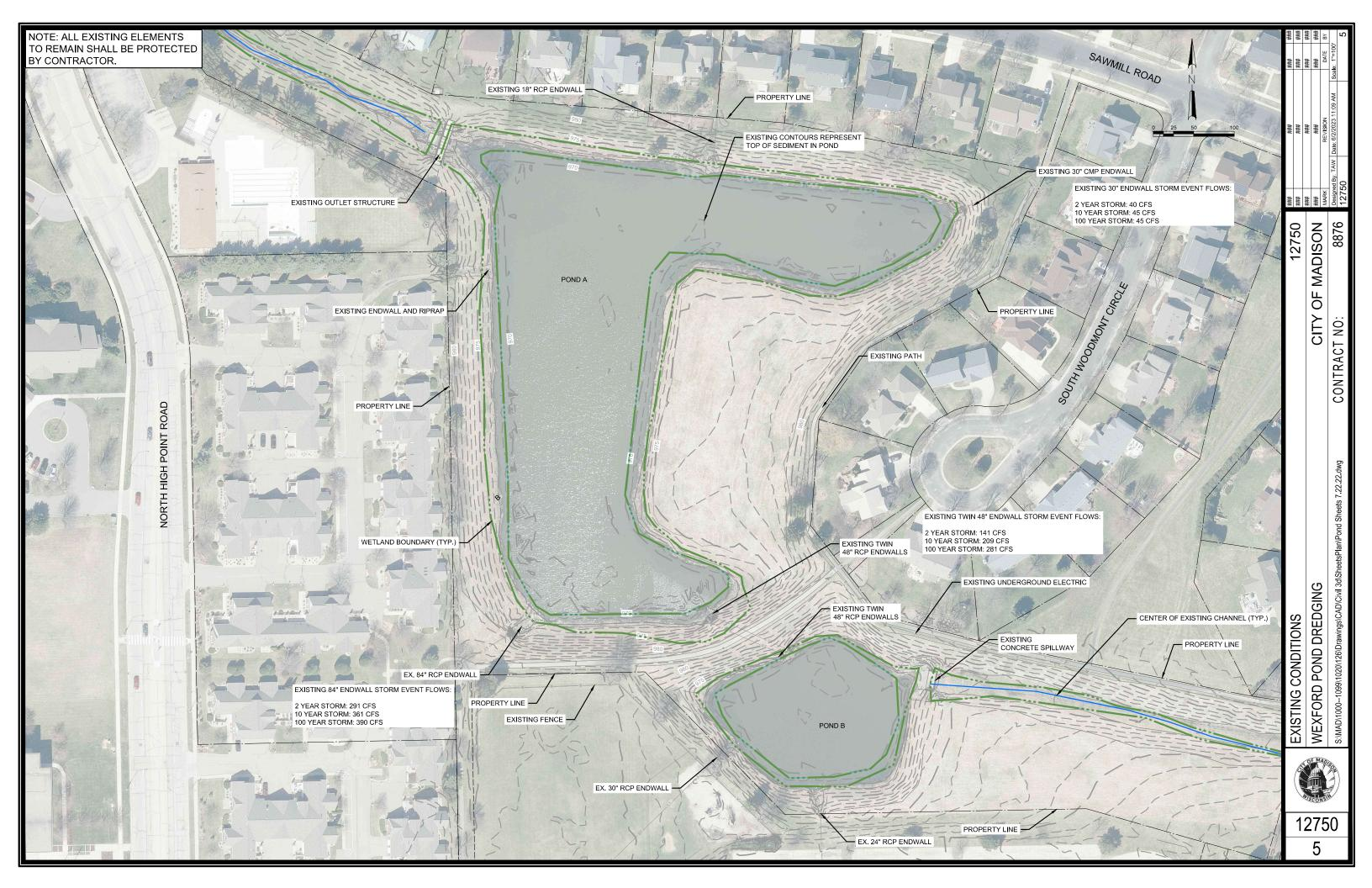
2

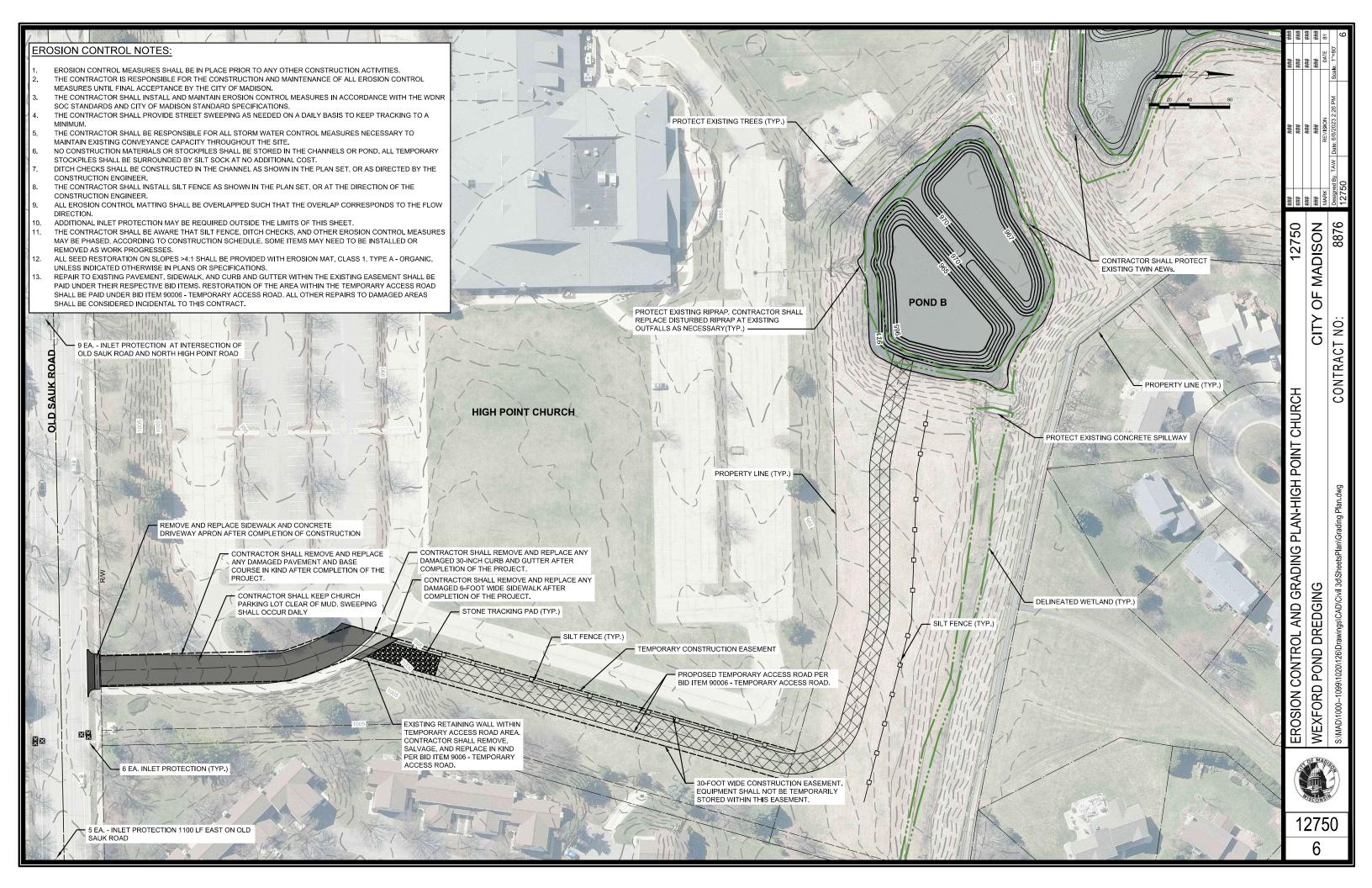


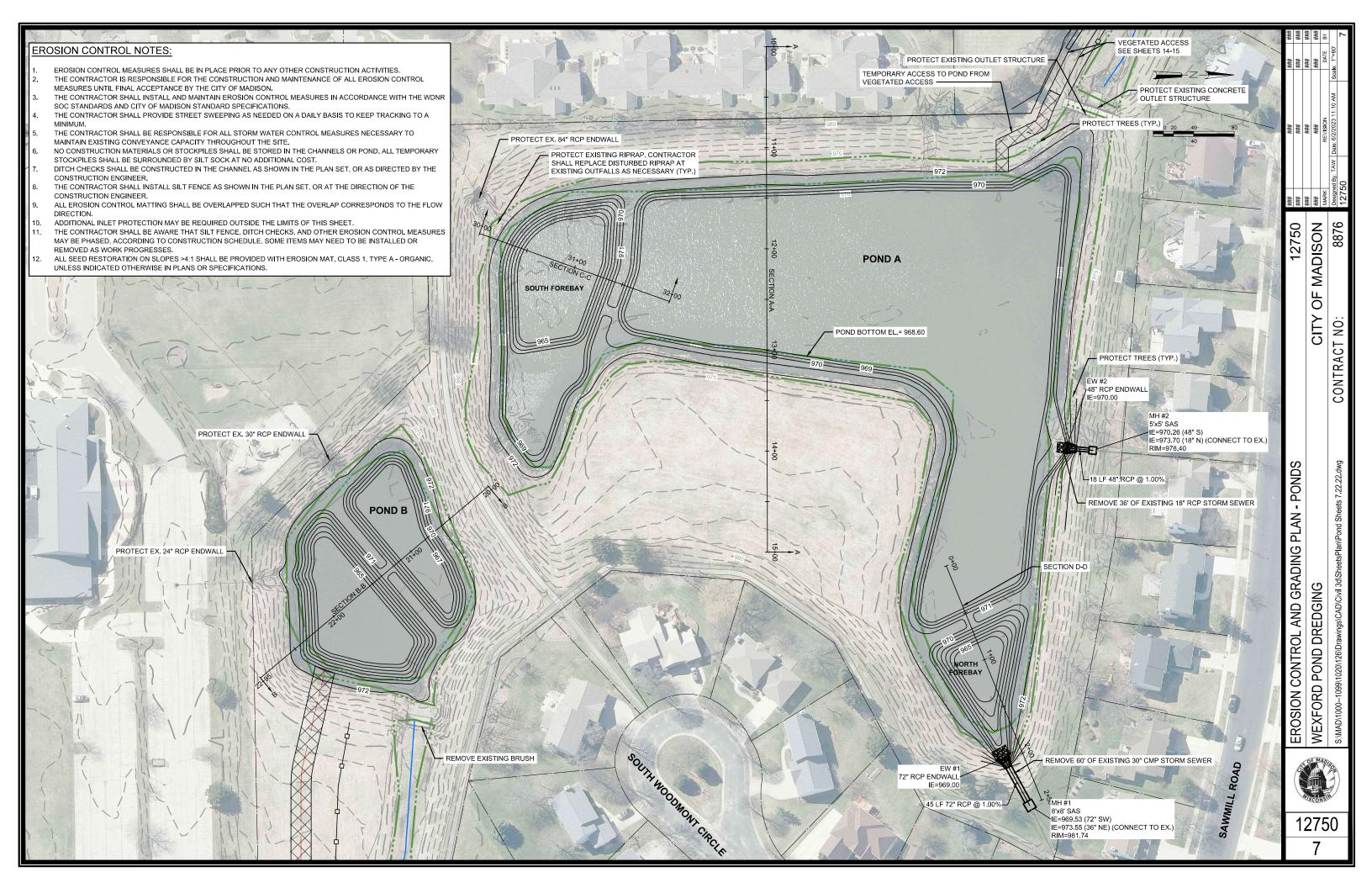


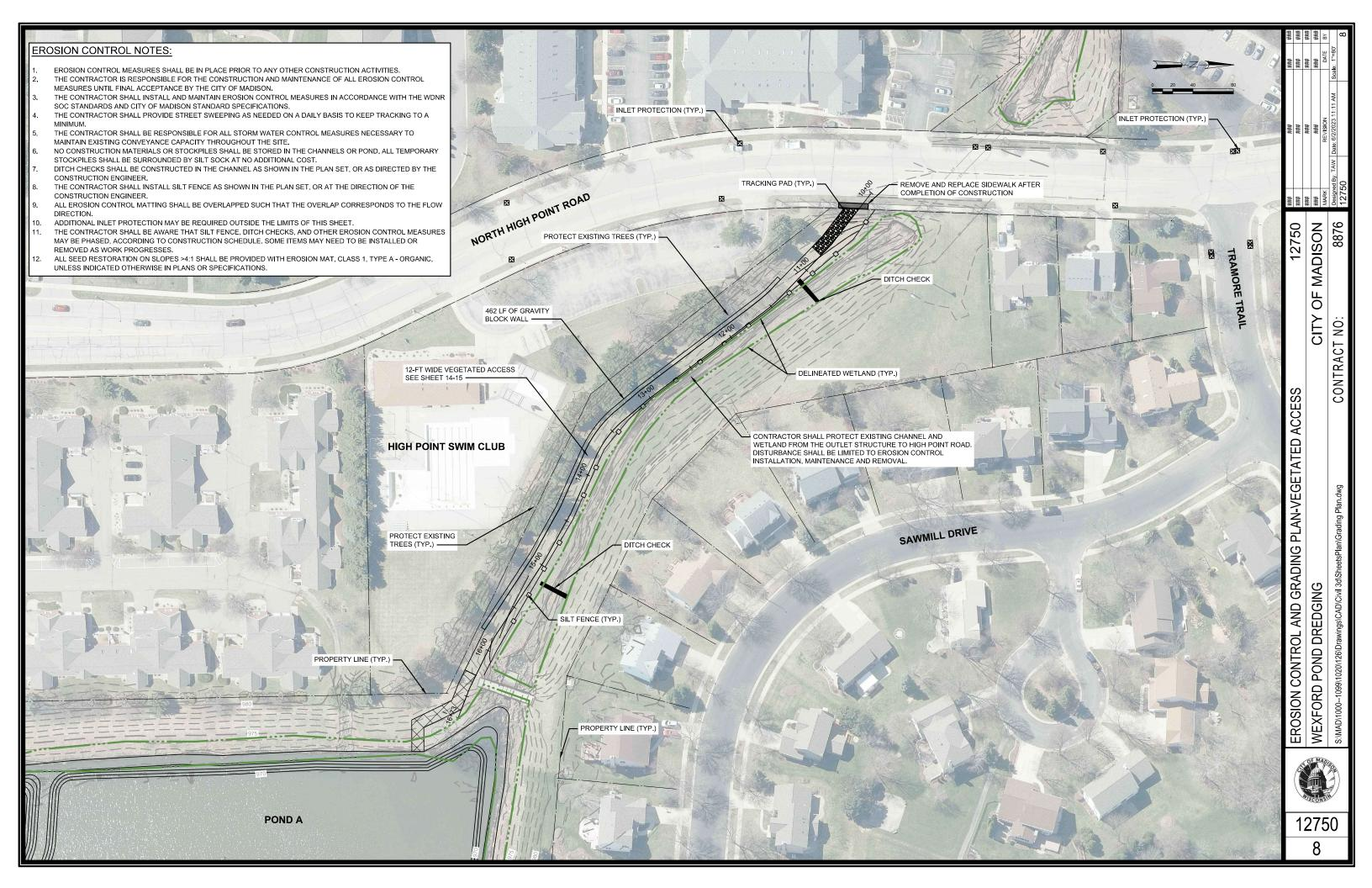
VEGETATED ACCESS/RETAINING WALL DETAIL

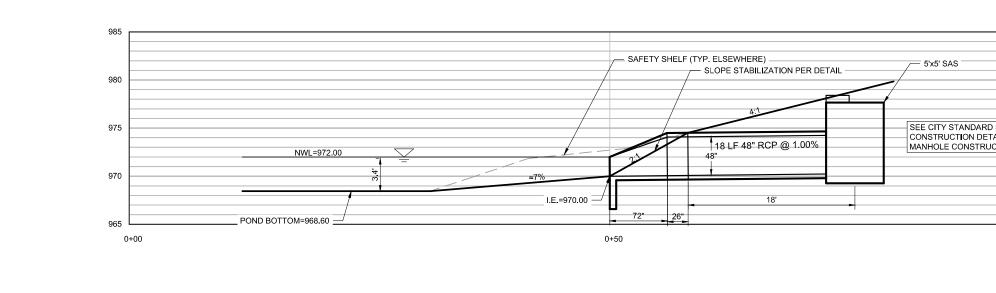
	###	### BY	4
	##	DATE	Scale: NONE
			Scale
			11:09 AM
	##	REVISION	Date: 6/2/2023 11:09 AM
			Designed By: TAW 12750
H VARIES BASED ON MANUFACTURER GN. CONTRACTOR SHALL MINIMIZE WIDTH IN	###	### ### MARK	
ER TO PROTECT ADJACENT TREES AND TAIN WORK ON CITY PROPERTY	12750	NO	8876
GRADE TO DRAIN. PROVIDE TOPSOIL AND UPLAND GRASS AND NON STRAT. SEED	127	DIS	ω
		MA MA	
		QF	
		CITY OF MADISON	CONTRACT NO:
			RAC <sup>-</sup>
BACKFILL AS SPECIFIED DRAINAGE AGGREGATE AS SPECIFIED			ONT
ON-WOVEN GEOTEXTILE FABRIC			S
PAD (CONCRETE AS SPECIFIED)			
х, , , , , , , , , , , , , , , , , , ,			D
			Plan Sheets.dwg
			Plan Sh
			an\Pond
			heetsPla
		Ъ	ivil 3d\S
	AILS	DGI	s\CAD\C
	DET,	DRE	Drawings
	NOI	OND	20\126\[
	RUCT	SD P	1099\10
	CONSTRUCTION DETAILS	WEXFORD POND DREDGING	S:\MAD\10001099\1020\126\Drawings\CAD\C\vil 3d\SheetsPlan\Pond
	CO	ME	S:\MAI
	<u>S</u>	OF MAD	SON A
	( al		
	1	275	0
		4	

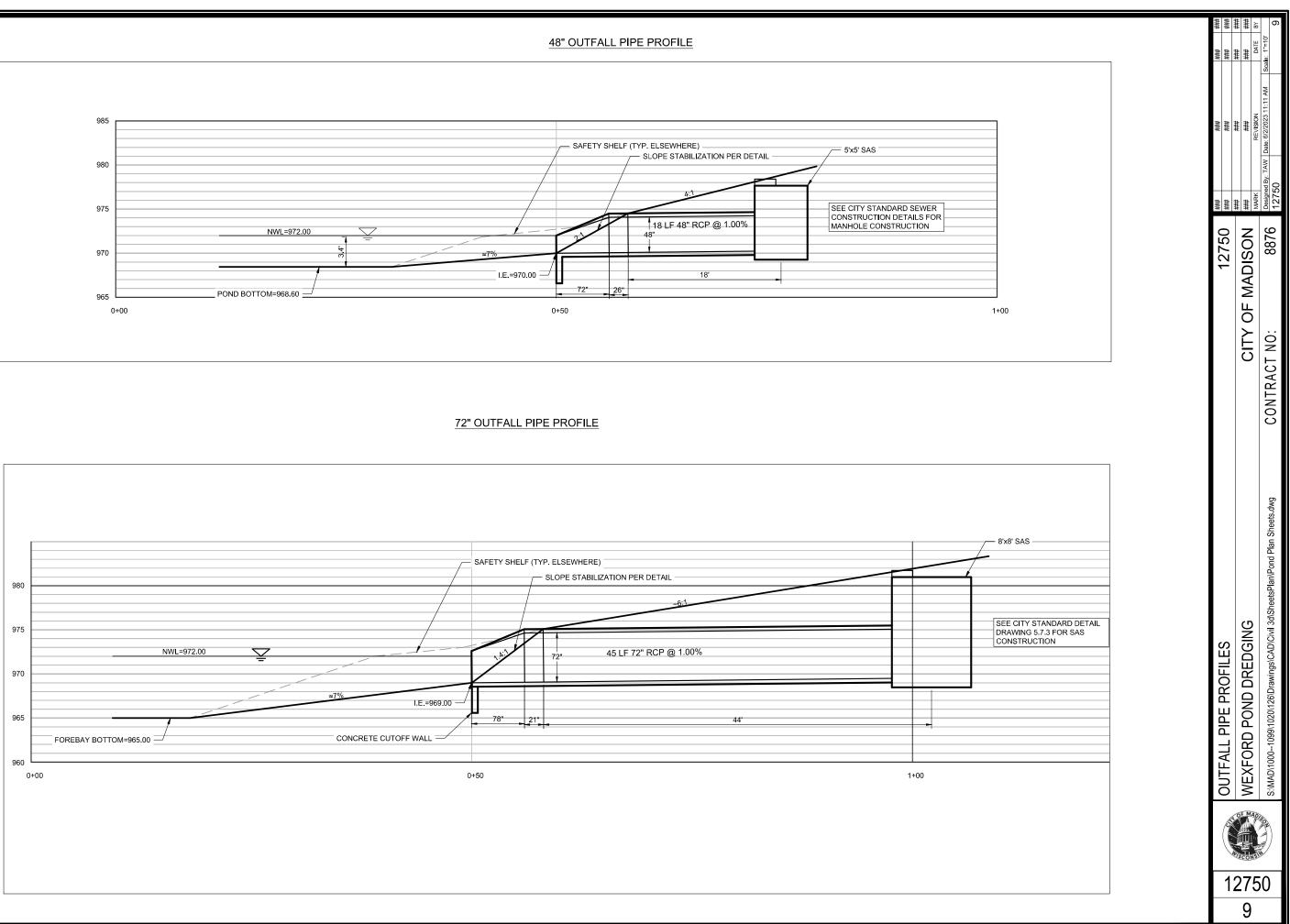










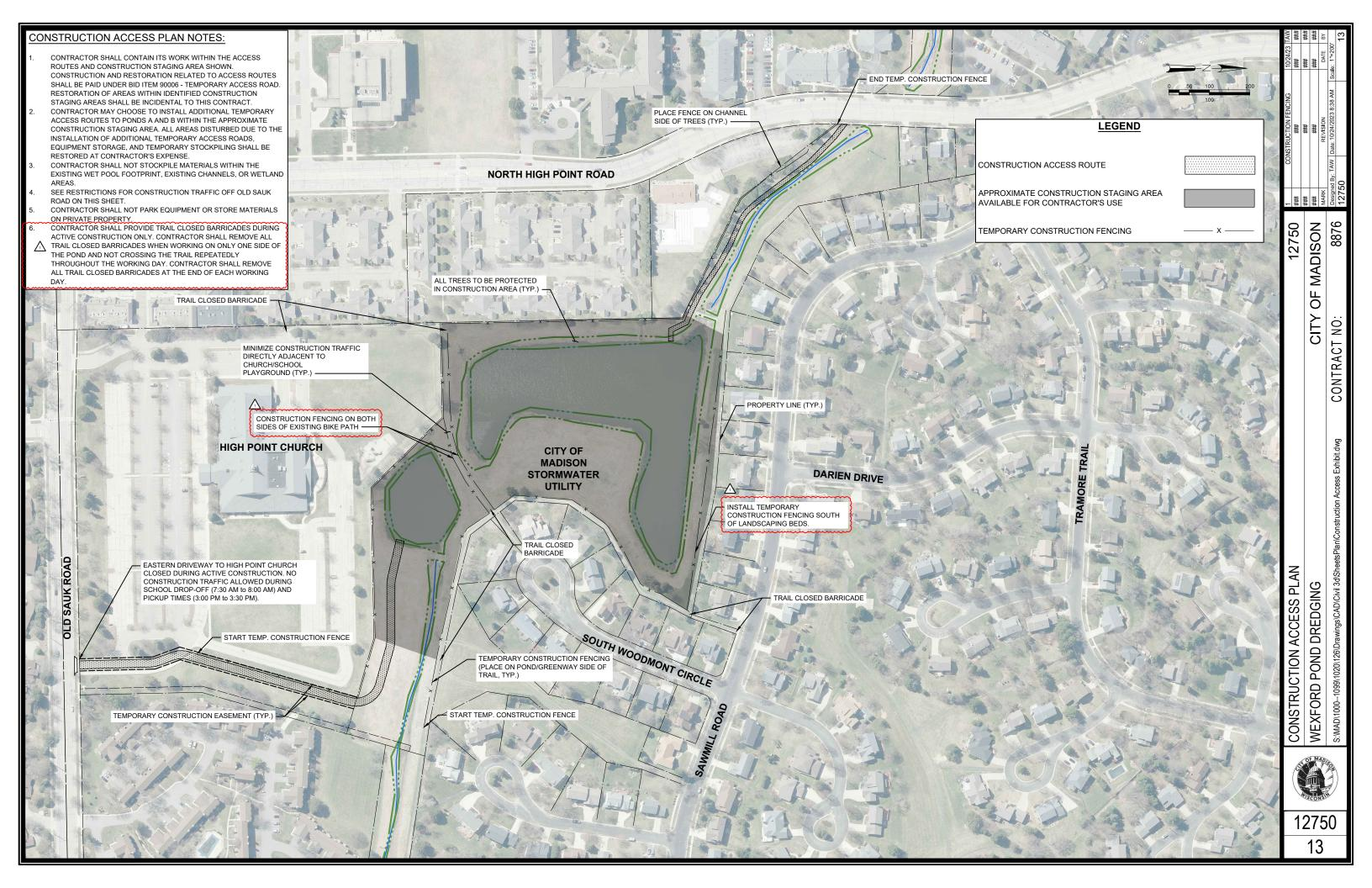


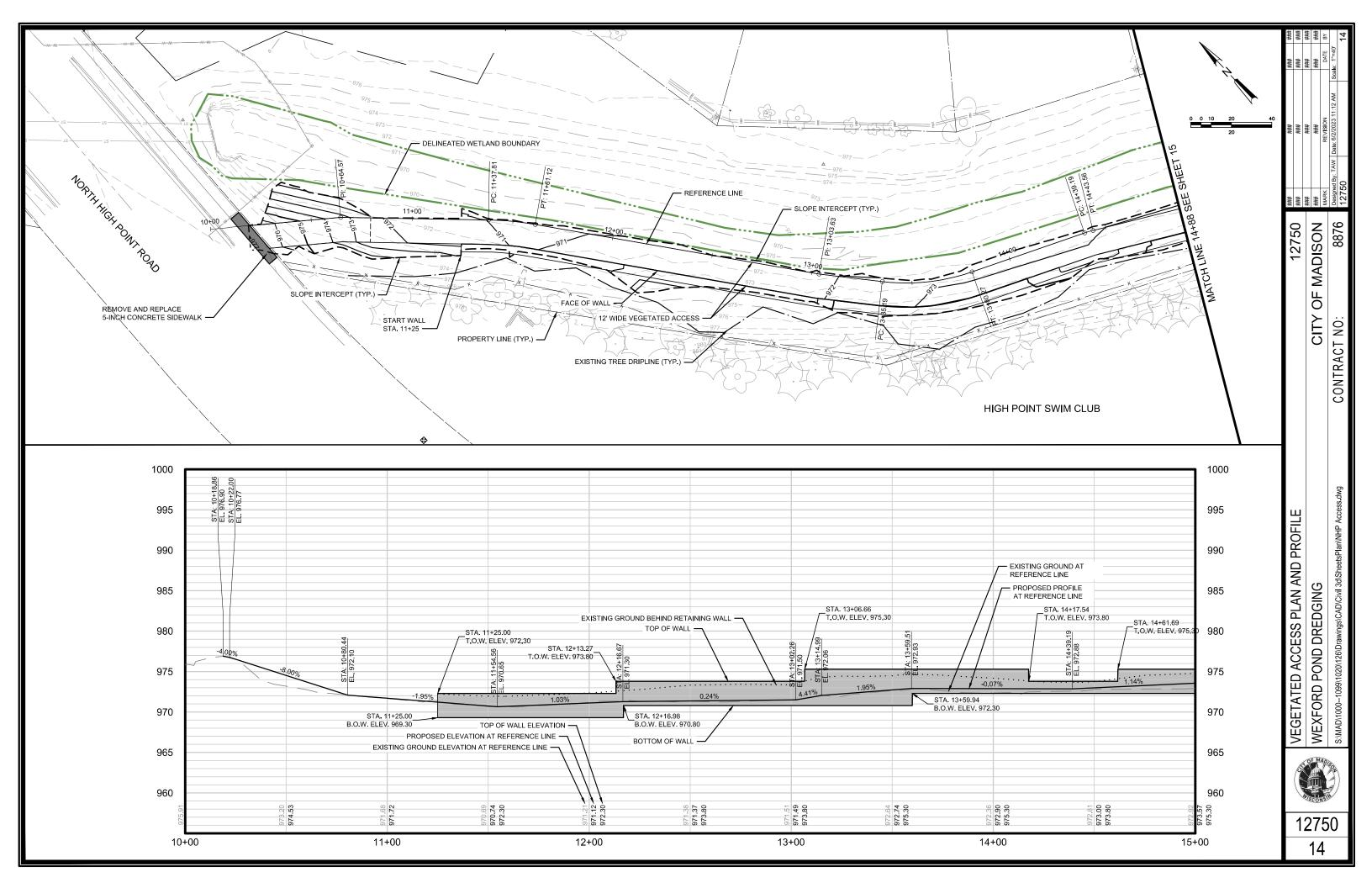


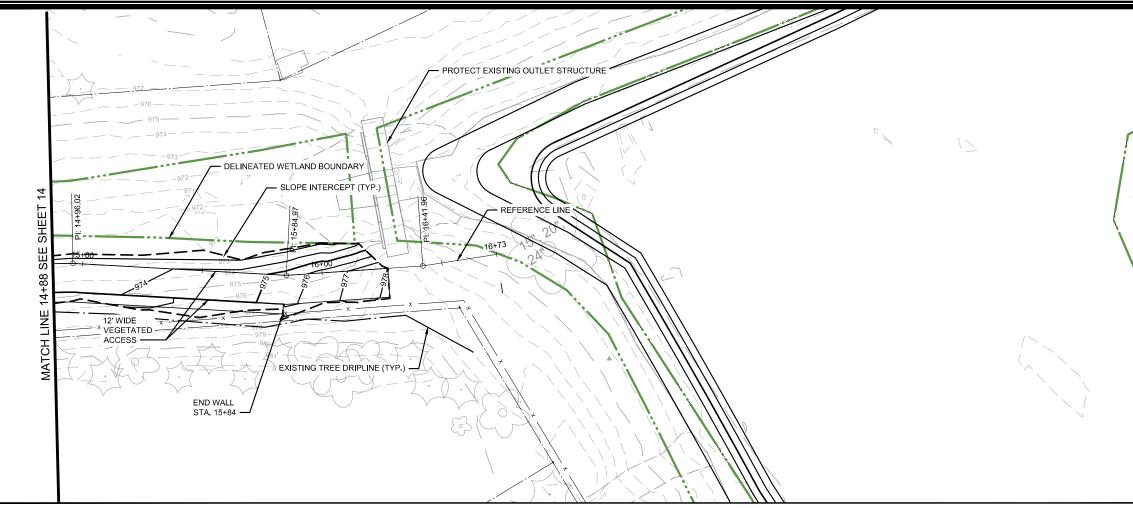


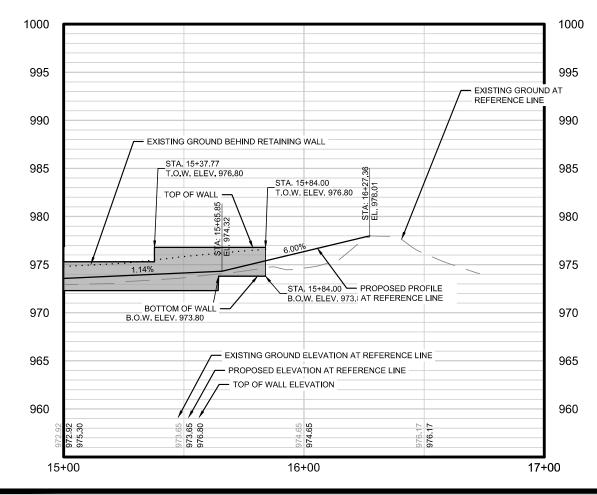







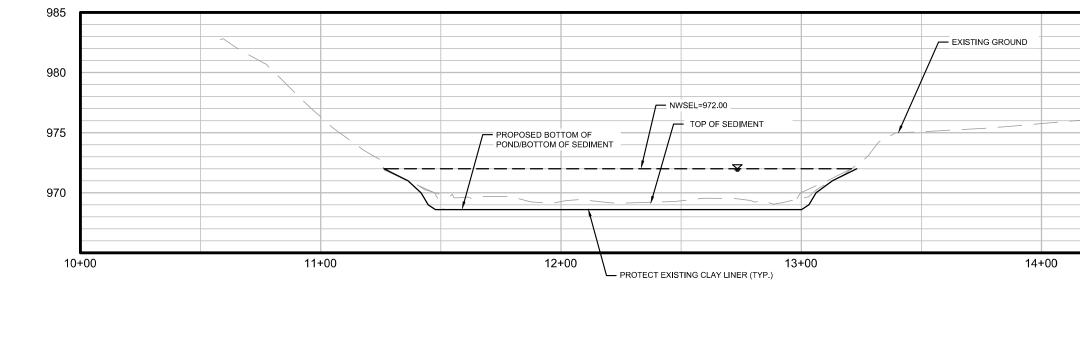




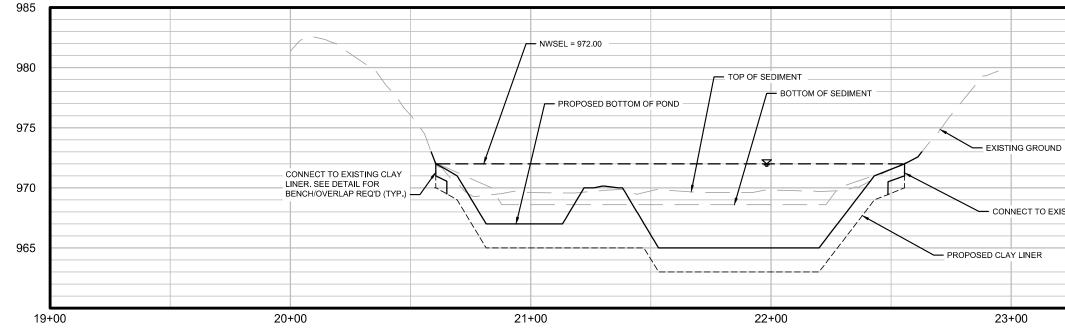


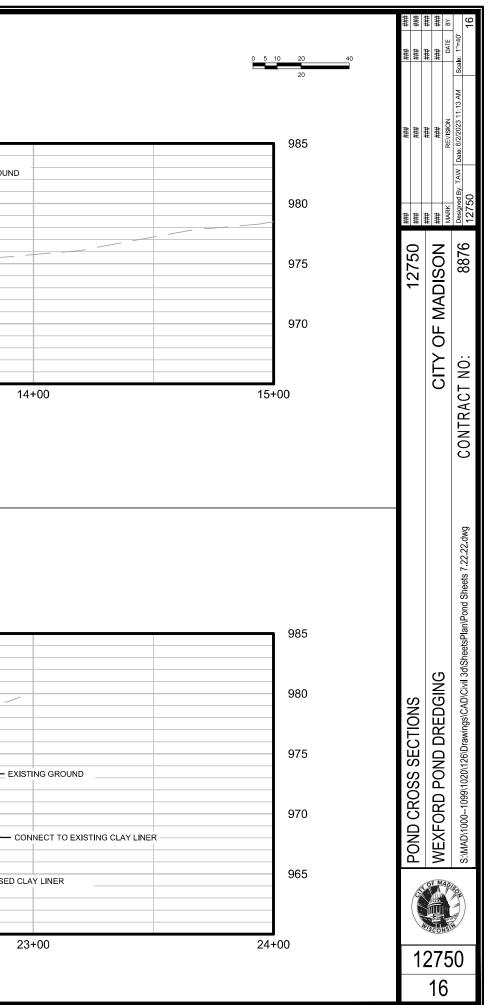


POND A - SECTION A-A

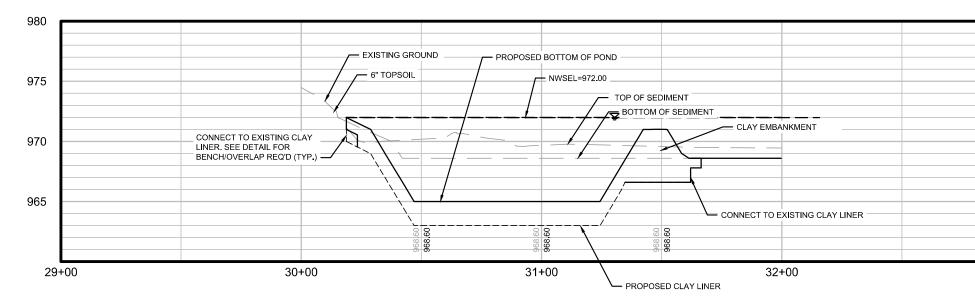


POND B - SECTION B-B





POND A - SECTION C-C



POND A - SECTION D-D

